Department of Energy – Office of Science Pacific Northwest National Laboratory

PNNL Sequim Campus Radionuclide Air Emissions Report for Calendar Year 2020

SF Snyder JP Rishel JM Barnett

May 2021

DISCLAIMER

This report was prepared as an account of work sponsored by an agency of the United States Government. Neither the United States Government nor any agency thereof, nor Battelle Memorial Institute, nor any of their employees, makes any warranty, express or implied, or assumes any legal liability or responsibility for the accuracy, completeness, or usefulness of any information, apparatus, product, or process disclosed, or represents that its use would not infringe privately owned rights. Reference herein to any specific commercial product, process, or service by trade name, trademark, manufacturer, or otherwise does not necessarily constitute or imply its endorsement, recommendation, or favoring by the United States Government or any agency thereof, or Battelle Memorial Institute. The views and opinions of authors expressed herein do not necessarily state or reflect those of the United States Government or any agency thereof.

PACIFIC NORTHWEST NATIONAL LABORATORY

operated by

BATTELLE

for the

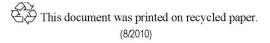
UNITED STATES DEPARTMENT OF ENERGY

under Contract DE-AC05-76RL01830

Printed in the United States of America

Available to DOE and DOE contractors from the Office of Scientific and Technical Information, P.O. Box 62, Oak Ridge, TN 37831-0062; ph: (865) 576-8401 fax: (865) 576-5728 email: reports@adonis.osti.gov

Available to the public from the National Technical Information Service 5301 Shawnee Rd., Alexandria, VA 22312
ph: (800) 553-NTIS (6847)
email: orders@ntis.gov orders@ntis.gov orders@ntis.gov http://www.ntis.gov Online ordering: http://www.ntis.gov



Department of Energy – Office of Science Pacific Northwest National Laboratory

PNNL Sequim Campus Radionuclide Air Emissions Report for Calendar Year 2020

SF Snyder JP Rishel JM Barnett

May 2021

Prepared for the U.S. Department of Energy under Contract DE-AC05-76RL01830

Pacific Northwest National Laboratory Richland, Washington 99352

Summary

The U.S. Department of Energy Office of Science Pacific Northwest Site Office has oversight and stewardship duties associated with the Pacific Northwest National Laboratory (PNNL) Sequim Campus. Facility operations include radiological operations with the potential to emit low levels of radioactive materials.

This report is prepared to document compliance with the Code of Federal Regulations, Title 40, Protection of the Environment, Part 61, *National Emission Standards for Hazardous Air Pollutants*, Subpart H, "National Emission Standards for Emissions of Radionuclides Other than Radon from Department of Energy Facilities" and Washington Administrative Code Chapter 246-247, *Radiation Protection—Air Emissions*. Compliance is determined by comparing the estimated effective dose equivalent (EDE) to the maximally exposed individual (MEI) with the 10 millirem per year (mrem/yr) U.S. Environmental Protection Agency (EPA) standard. The PNNL Sequim Campus has only fugitive emissions sources. Despite the fact that the regulations are intended for application to point source emissions, fugitive emissions are included with regard to complying with the EPA standard.

The EDE to the PNNL Sequim Campus MEI due to routine operations in 2020 was 3.5E-05 mrem (3.5E-07 mSv). No non-routine emissions occurred in 2020. The PNNL Sequim Campus is in compliance with the federal and state 10 mrem/yr standard.

For further information concerning this report, you may contact Thomas M. McDermott, U.S. Department of Energy, Pacific Northwest Site Office, by telephone at (509) 372 4675 or by e-mail at tom.mcdermott@science.doe.gov.

CERTIFICATION OF PNNL-22342-9

DOE-SC Pacific Northwest National Laboratory Sequim Campus Radionuclide Air Emissions Report Calendar Year 2020

I certify under penalty of law that I have personally examined and am familiar with the information submitted herein and, based on my inquiry of those individuals immediately responsible for obtaining the information, I believe that the submitted information is true, accurate, and complete. I am aware that there are significant penalties for submitting false information, including the possibility of fine and imprisonment. See, 18 U.S.C. 1001. [verbatim from 40 CFR 61, Subpart H, 61.94(b)(9)]

Roger E. Snyder Snyder Date: 2021.05	d by Roger E13 10:01:31 -07'00' 05/13/2021
Roger E. Snyder, Manager	Date

Roger E. Snyder, Manager U.S. Department of Energy Pacific Northwest Site Office

Acronyms and Abbreviations

BMI Battelle Memorial Institute
CFR Code of Federal Regulations

Ci curie

CY calendar year

DOE U.S. Department of Energy

DOE-SC U.S. Department of Energy, Office of Science

EDE effective dose equivalent

EPA U.S. Environmental Protection Agency

Major a radioactive point source having a radiological dose potential of greater than

0.1 mrem/yr EDE, based on emissions that would result if all pollution-control equipment

did not exist but facility operations were otherwise normal

MCRL Marine and Coastal Research Laboratory

MEI maximally exposed individual

Minor a radioactive point source having a radiological dose potential of less than or equal to

0.1 mrem/yr EDE, based on emissions that would result if all pollution-control equipment

did not exist but facility operations were otherwise normal

mrem millirem [i.e., 1×10^{-3} rem] MSL Marine Sciences Laboratory

mSv millisievert

NESHAP National Emission Standards for Hazardous Air Pollutants

NOC Notice of Construction

PNNL Pacific Northwest National Laboratory

PTE potential-to-emit

RAEL Radioactive Air Emissions License

rem roentgen equivalent man UDF unit-release dose factor

WAC Washington Administrative Code

WDOH Washington State Department of Health

Contents

Sum	mary	iii
CER	TIFI	CATION OF PNNL-22342-9v
Acro	nym	s and Abbreviationsvii
1.0	Intro	oduction1
	1.1	PNNL Sequim Campus Description
2.0	Rad	ionuclide Air Emissions6
	2.1	Major, Minor, and Fugitive Emissions Points
3.0	Dos	e Assessment
	3.1	Dose Model and Potential Receptors
	3.2	Compliance Assessment
4.0	Sup	plemental Information
	4.1	Collective Dose Estimate
	4.2	Compliance Status with Subparts Q and T of 40 CFR 61
	4.3	Other Supplemental Information
5.0	Refe	erences
App		A List of Radioactive Materials Handled or Potentially Handled, or Authorized for Use e PNNL Sequim Campus in 2020
App	endix	B COMPLY Unit Dose Factors
		Figures
Figu	re 1.	1. PNNL Sequim Campus in Northwestern Washington State
Figu	re 1.	2. PNNL Sequim Campus including Tidelands
Figu	re 1.	3. PNNL Sequim with Central Campus and 2020 MEI Location Identified
Figu	re 1.4	4. MSL-1 Building
Figu	re 1.:	5. MSL-5 Building5
		Tables
Tabl	e 1.1	. 2020 Meteorological Summary for Sequim, Washington
Tabl	e 2.1	. 2020 PNNL Sequim Campus J-MSL Emissions
Tabl	e 3.1	. Potential PNNL Sequim Campus MEI Locations and Distances to Boundary9
Tabl	e 3.2	. PNNL Sequim Campus 2020 MEI Dose Summary
Tabl	e 4.1	. Populations and Significant U.S. Cities within 50 Miles of the PNNL Sequim Campus 11

1.0 Introduction

The Pacific Northwest National Laboratory (PNNL) Sequim Campus is located on the coast of Washington State's Olympic Peninsula (Figure 1.1). The Pacific Northwest Site Office of the U.S. Department of Energy (DOE) Office of Science oversees PNNL Sequim Campus activities through an exclusive use contract with Battelle Memorial Institute (BMI). The PNNL Sequim Campus is DOE's only marine research laboratory. The PNNL Sequim Campus is also referred to as the Marine and Coastal Research Laboratory (MCRL). Both the PNNL Sequim Campus, as indicated in this report, and MCRL are the same DOE-SC facility.

This radiological air emissions report meets the Washington Department of Health (WDOH) requirements for radiological National Emission Standards for Hazardous Air Pollutants (NESHAP) compliance reporting for the activities at the PNNL Sequim Campus for calendar year (CY) 2020. Site air effluent emissions are governed under WDOH Radioactive Air Emissions License (RAEL)-014, Renewal 1. Compared to the prior year, radiological laboratory activities have not substantially changed. Sequim Campus on-site activities were reduced in March 2020 due to the COVID-19 pandemic. This pandemic response did not impact the considerations or calculations for this compliance report, largely as a consequence of the low level of radiological operations at the site.

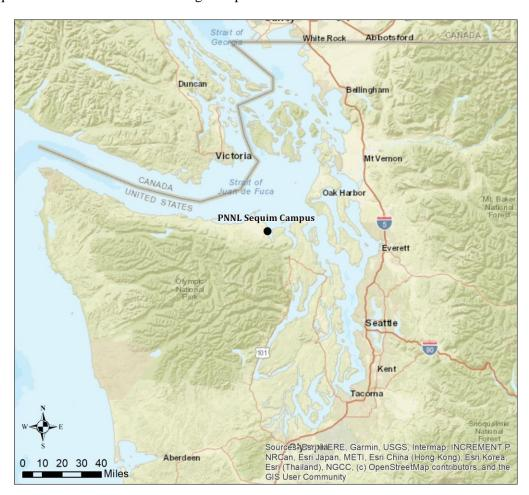


Figure 1.1. PNNL Sequim Campus in Northwestern Washington State

1.1 PNNL Sequim Campus Description

Research operations at the PNNL Sequim Campus include forested, coastal, tidal, and developed lands with analytical and general purpose laboratories. In addition, the PNNL Sequim Campus research uses a state-of-the-art waste seawater treatment system, a dock facility for a 28-foot research vessel, and a specialized scientific diving boat.

The PNNL Sequim Campus is shown in Figure 1.2 and Figure 1.3. The CY2019 report had indicated an adjacent Battelle (privately owned) land buffer as part of the Sequim Campus. For CY2020, this buffer land is excluded. This change is consistent with the Master Plan for DOE operations at the PNNL Sequim Campus (PNSO 2020). The impact of this change is that the 63-ac BMI land portion is now considered "offsite" with respect to PNNL Sequim for CY2020. The BMI land buffer remained free of public occupants in 2020. The use of a "Central Campus" emission location as shown in Figure 1.3 (see yellow marker) was selected because it is considered central to all operations areas and is utilized for the site dose assessment. The entire PNNL Sequim Campus as presented in this report encompasses 117 acres of dry lands (65 ac) and tidelands (52 ac), of which about 7.5 acres has been developed for research operations.



Figure 1.2. PNNL Sequim Campus including Tidelands

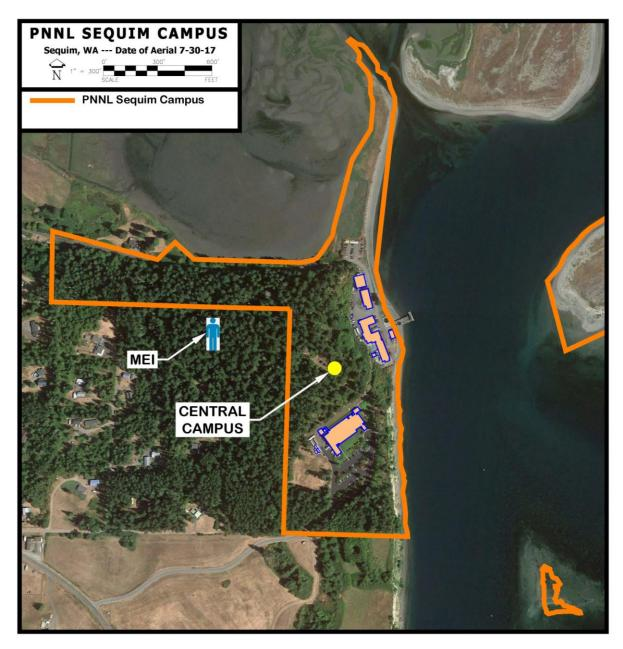


Figure 1.3. PNNL Sequim with Central Campus and 2020 MEI Location Identified

The PNNL Sequim Campus lies on the shores of the Strait of Juan de Fuca and is in the rain shadow of the Olympic Mountains in Clallam County, at approximate coordinates 48°04'40" N, 123°02'55" W. Despite its coastal location, it receives less than 15 inches of rainfall on average annually. Average monthly temperatures range from 31°F to 70°F. Meteorology at the PNNL Sequim Campus in 2020 is summarized in Table 1.1. Average winds and temperatures in 2020 were typical of historical norms, with total precipitation above average for the year.

Table 1.1 . 2020 Meteorological Summary for	Seguim.	Washington
--	---------	------------

Parameter	2020	2016-2020 Averages
Average Temperature	50.25°F (10.1°C)	50.31°F (10.2°C)
Average Wind Speed (a)	3.0 mph (1.3 m/s)	3.1 mph (1.4 m/s)
Predominant Wind Direction (from) ^(b)	W/WNW	n/a
Total Precipitation	19.6 in. (49.8 cm)	15.7 in. (39.9 cm)

Data courtesy of WSU AgWeatherNet (accessed 2/13/2020: http://weather.wsu.edu/?p=93250 / Sequim Station).

(b) See Appendix B, Table B.3.

Nearby Washington State cities are Sequim (population 6,600), Port Angeles (population 19,000), and Port Townsend (population 9,100) (DOC 2011). Seattle is approximately 50 miles from the PNNL Sequim Campus. The nearest sea border with Canada is about 17 miles from the PNNL Sequim Campus in the Salish Sea; the nearest Canadian land border is about 25 miles northwest from the Campus.

The PNNL Sequim Campus research may emit low levels of radioactive material. Radiological emissions predominantly occur from laboratories in two buildings: MSL-1 and MSL-5 (Figure 1.2, Figure 1.4, and Figure 1.5). Radiological laboratories activities include:

- conducting biological, chemical, and physical studies in which marine or aquatic environmental conditions need to be maintained:
- maintenance of a "cleanroom" for ultra-low-level trace measurements in environmental media;
- storage of radioactive and mixed waste; and
- laboratory space that could be set up for radiological work.




Figure 1.4. MSL-1 Building

⁽a) As-recorded, results. After removing wind speed records in hourly results that were below the detection threshold of the sensor [1 mph (0.45 m/s)], the re-calculated average wind speed in 2020 was 3.5 mph (1.6 m/s), with calms (i.e., <1 mph results) considered evenly distributed across all 16 wind directions.



Figure 1.5. MSL-5 Building

2.0 Radionuclide Air Emissions

This section describes the registered PNNL Sequim Campus emission unit operations during CY 2020. Information regarding the radionuclides of concern, emission rates, and emission unit physical characteristics are described.

2.1 Major, Minor, and Fugitive Emissions Points

A single nonpoint source minor emission unit, J-MSL, is registered with the state of Washington under the RAEL-014, Renewal-1. J-MSL is a sitewide emission unit. Essentially, any structure or abatement controls from which an emission traverses are disregarded when compliance determinations are estimated. The PNNL Sequim Campus had no major emission units in 2020.

Radioactive air emissions continue to be well below the criteria for classification as a minor emission unit (i.e., potential-to-emit [PTE] contribution is < 0.1 millirem per year [mrem/yr] effective dose equivalent [EDE] to the maximally exposed individual [MEI]). J-MSL is also classified as a Potential Impact Category-4 (licensed PTE of ≤ 0.001 mrem/yr) emission unit (Barnett 2018).

Campus radiological operations emit very low levels of radioactive materials. Appendix A contains the full list of radionuclides that may be handled at the PNNL Sequim Campus. The 2020 radioactive material emissions to the air are given in Table 2.1. The 40 CFR 61, Appendix D method of determining unabated emissions was used. No radioactive gases were emitted from J-MSL in 2020.

Table 2.1. 2020 PNNL Sequim Campus J-MSL Emissions

	1 1	$\frac{2020 - J\text{-MSL}^{(a,b)}}{}$
Nuclide /	Type	(Ci)
K-40	Beta	7.65E-12
Fe-55	Beta	3.46E-14
Co-57	Beta	9.46E-15
Co-60	Beta	1.90E-12
Sr-90	Beta	1.36E-09
Tc-99	Beta	4.52E-10
Ru-106	Beta	7.83E-13
Sb-125	Beta	1.05E-12
I-125	Beta	1.77E-10
I-129	Beta	2.30E-17
Cs-134	Beta	6.28E-12
Cs-137	Beta	2.78E-08
Eu-152	Beta	6.19E-14
Eu-154	Beta	1.28E-13
Eu-155	Beta	1.78E-14
Pb-210	Beta	1.28E-13
Po-208	Alpha	3.55E-12
Po-209	Alpha	1.40E-11
Ra-226	Alpha	4.33E-13
Ra-228	Beta	4.96E-14
Th-228	Alpha	2.60E-13
Th-230	Alpha	1.53E-13
Th-232	Alpha	3.95E-13
U-234	Alpha	7.31E-09
U-235	Alpha	3.38E-10
U-238	Alpha	8.14E-09
Np-237	Alpha	3.90E-14
Pu-238	Alpha	1.77E-13
Pu-239	Alpha	1.12E-12
Pu-240	Alpha	3.87E-13
Pu-241	Beta	3.62E-13
Am-241	Alpha	3.84E-12
Cm-244	Alpha	5.33E-14
	Total Alpha Ci	1.58E-08
	Total Beta Ci	2.98E-08
	TOTAL (Ci)	4.56E-08

⁽a) "Beta" (gray-shaded) includes beta- and gamma-emitters.(b) Emissions based on 40 CFR 61, Appendix D methods.

3.0 Dose Assessment

This section describes the potential impact of PNNL Sequim Campus radiological air emissions. Radiological operations at the Campus have not changed substantially from the prior year.

3.1 Dose Model and Potential Receptors

The COMPLY Code version 1.7 (Level 4) (EPA 1989) was used for estimating dose for comparison to the U.S. Environmental Protection Agency (EPA) standard of 10 mrem/yr EDE to any member of the public (40 CFR 61, Subpart H, and WAC 246-247). This code is approved for use for compliance determination (40 CFR 61, Subpart H).

COMPLY input for the 2020 dose assessment are provided in this section and Appendix B. The distance from source-to-receptor reflects the use of a "Central Campus" emission location assumption (N 48° 4′ 42.45", W 123° 2′ 48.51"; Google Earth, image date July 30, 2017) (see Figure 1.3, yellow marker). This Central Campus location was selected because it is considered central to all operations areas. This Central Campus location did not change with the new boundaries identified for the PNNL Sequim Campus in 2020. Further details regarding dose assessment assumptions can be found in Snyder et al. 2019 and Snyder 2020.

Potential MEI locations for each of the 16 compass directions are provided in Table 3.1. Distances from the assumed Central Campus upland release location to the lowland boundary locations are determined by the straight-line path to account for the additional plume transport distance resulting from the vertical difference of the upland (~30 m above the shore) and shore boundaries [i.e., rather than only using the horizontal (map) distance]. The nearest location where a member of the public would actually reside or abide (e.g., dwelling, business, school, office) relative to the Central Campus emission location was determined to be 230 m WNW. Food for the MEI was assumed to be grown at the MEI location.

Potential maximum annual air locations are boundary locations in each of the 16 compass directions provided in Table 3.1. Some of these distances were updated as a result of the change in the Campus boundary. The boundary locations do not take credit for the farther tideland boundary of Figure 1.2. The maximum annual air location (WAC 2007) dose was determined by COMPLY modeling. No members of the public routinely inhabit these boundary locations; food modeling in COMPLY for this maximum annual air location assumed food to be grown at a distance resulting from averaging all terrestrial boundary distances, 145 m (476 ft) from Central Campus, as an overestimating assumption.

Table 3.1. Potential PNNL Sequim Campus MEI Locations and Distances to Boundary

		Smallest Distance to the	
Direction from Smallest Distance to a		PNNL Sequim Boundary	
Central Campus	Potential MEI Location	Potential Maximum Air Location	
N	1,834 m, res	319 m	
NNE	30,670 m, busi	211 m	
NE	10,000 m, busi	147 m	
ENE	1,877 m, res	129 m	
Е	1,979 m, res	131 m	
ESE	2,678 m, res	154 m	
SE	3,693 m, res	176 m	
SSE	1,532 m, busi	474 m	
S	720 m, res	291 m	
SSW	723 m, res	230 m	
SW	340 m, res	95 m	
WSW	276 m, res	81 m	
W	234 m, res	80 m	
WNW	230 m, res	81 m	
NW	1,261 m, busi	96 m	
NNW	840 m, res	220 m	

Central Campus point and PNNL Sequim Campus boundary (see Figure 1.3).

Blue cell highlight = a conservative shore location where no member of the public could occupy 24/7 and not the farther out tideland boundary location.

res = residential structure.

busi = business (NNE and NE are parks on small-island parks; SSE is a marina park; NW is a sewage treatment plant).

3.2 Compliance Assessment

The dose standard in 40 CFR 61, Subpart H, applies to radionuclide air emissions, other than radon, from DOE facilities. The emissions from Table 2.1 resulted in the MEI doses reported in Table 3.2. The 230 m WNW receptor location was determined to be the MEI location (40 CFR Part 61, Subpart H, and WAC 2019) based on the COMPLY Level 4 evaluation of all potential receptors and use of Sequim 2020 meteorology (see Appendix B). This MEI location is indicated in Figure 1.3.

Doses were estimated using a unit-release dose factor (UDF_r) times the release rate (A_r) for radionuclide "r" [i.e., UDF_r (mrem/yr per 1 Ci_{released}/yr) \times A_r (Ci_{released}) = D_r (mrem/yr)]. COMPLY v1.7.1, Level 4-determined UDFs, the 2020 wind rose, and other input used in the 2020 dose assessment are indicated in Appendix B.

As a conservative (overestimating) assumption, all alpha activity releases were assumed to be Am-241. All beta activity releases were assumed to be Cs-137. For radionuclides, where using the generic nuclide does not produce a conservative result (i.e., I-125, I-129, Pb-210, Ra-228, Th-232, and Np-237), external calculations verified that a nuclide-specific dose calculation would not change the last significant digit of the final reported alpha or beta dose, even though the nuclide-specific dose factor was greater than the generic beta or alpha dose factor used.

The dose assigned to the 2020 PNNL Sequim Campus MEI overestimates any actual offsite dose that receptor might receive. The MEI dose is 230 m (755 ft) WNW of the Central Campus location. Table 3.2 summarizes emissions and MEI dose results.

Table 3.2. PNNL Sequim Campus 2020 MEI Dose Summary

Data	Alpha	Beta	Total
J-MSL Releases (Ci)	1.58E-08	2.98E-08	4.6E-08 Ci
Annual MEI Dose (mrem) (a,b)	3.3E-05	2.4E-06	3.5E-05 mrem
Dose Contributions	93%	7%	100%

- (a) Unit dose factor for Am-241 applied to estimate dose.
- (b) Unit dose factor for Cs-137 applied to estimate dose.

The EDE to the 2020 PNNL Sequim Campus MEI from routine J-MSL emissions was 3.5E-05 mrem (3.5E-07 mSv) for 40 CFR Part 61, Subpart H, and WAC 246-247 compliance reporting. The 2019 MEI estimate was 2.8E-04 mrem (2.8E-06 mSv) EDE (also see Snyder and Barnett 2020).

Comparing the PNNL Sequim Campus 2020 MEI dose to average U.S. background radiation (NCRP 2009):

Annual natural background radiation	310.0	mrem/yr
Daily natural background radiation	0.85	mrem/d
Hourly natural background radiation	0.035	mrem/hr
• Per minute natural background radiation	0.00059	mrem/min
• PNNL Sequim Campus 2020 MEI dose	0.000035	mrem/yr
Per second natural background radiation	0.0000098	mrem/sec

The EDE to the maximally impacted boundary location was modeled, indicating the at-boundary location where maximum air concentrations of radioactive materials are modeled. This location is on a shore 131 m (420 ft) E of the Central Campus location. The wind rose option, using 2020 meteorology and all potential boundary locations (Table 3.1), was input for this receptor evaluation. Food (vegetables, milk, meat) was assumed to be grown 145 m (476 ft) from the release location. The estimated dose to this boundary-location individual, assumed to be at this shore location 24/7, is 4.0E-04 mrem (4.0E-06 mSv), which is well below the 10 mrem/yr dose standard for WAC 2007 reporting.

4.0 Supplemental Information

This section provides supplemental information related to PNNL Sequim Campus radionuclide air emissions in 2020. Supplemental information is provided as part of a Memorandum of Understanding between DOE and EPA (DOE 1995). Collective dose information is reported under DOE O 458.1 requirements (DOE 2020).

4.1 Collective Dose Estimate

An estimated 2.35 million people live within 50 miles (80 km) of the PNNL Sequim Campus, with about 362,000 of those residing in Canada (Zuljevic et al. 2016). The populations and the major U.S. cities at various distances from the Campus are given in Table 4.1. Victoria, British Columbia, is the only major Canadian city within 50 miles of the PNNL Sequim Campus and is more than 20 miles from the Campus.

1	C	1
Population at Indicated Distance ^(a)	Distance (miles)	Cities at Indicated Distances
29,097	0–10	City of Sequim
55,533	10-20	Port Angeles
240,311	20-30	Oak Harbor
701,151	30–40	Anacortes, Bremerton (portion), Edmonds, Everett (portion), Friday Harbor, Marysville (portion), Poulsbo, Shoreline, Stanwood
1,322,999	40–50	Bothell, Bremerton (portion), Everett (portion), Kirkland, Lynnwood, Marysville (portion), Mount Vernon, Seattle (large portion), West Seattle
(a) Zuljevic et al. 2016		

Table 4.1. Populations and Significant U.S. Cities within 50 Miles of the PNNL Sequim Campus

The 2020 collective dose was estimated assuming that the total curies released (Table 3.2) were dispersed in a single direction. The maximum collective dose was determined to result from dispersion to the west, which only contains U.S. populations. The MEI dose (3.5E-5 mrem) was multiplied by a population-weighted air concentration in the direction of maximum collective impact for a collective dose of 3.9E-5 person-rem. If the release were dispersed only to the maximum Canadian sector (NNW), the maximum estimated Canadian collective dose would be 1.6E-5 person-rem. Dispersal toward the large, but distant, Seattle population sector (SE) would have resulted in a collective dose about 75% less than the collective U.S. dose indicated.

4.2 Compliance Status with Subparts Q and T of 40 CFR 61

- No storage or disposal of radium-bearing materials occurs at the PNNL Sequim Campus; therefore, 40 CFR 61, Subpart Q does not apply to PNNL Sequim Campus operations.
- No uranium mill tailings or ore disposal activities have been conducted at the PNNL Sequim Campus; therefore, 40 CFR 61, Subpart T does not apply to PNNL Sequim Campus operations.

4.3 Other Supplemental Information

- Periodic confirmatory measurement information is not required by the PNNL Sequim Campus Notice of Construction (NOC).
- The PNNL Radioactive Material Tracking system is used to manage potential emissions below permit thresholds, resulting in overall confirmation of inventory limits and emissions estimates to respective NOCs.
- Quality assurance program status of compliance with 40 CFR 61, Appendix B, Method 114 does not apply because no air sampling is conducted at the PNNL Sequim Campus.
- There were no radon emissions in 2020.
- There were no unplanned emissions in 2020.
- A review of radiological assessment needs under the license renewal was completed in 2019 (Snyder et al. 2019), as an update to the Data Quality Objects report (Barnett et al. 2012). Final recommendations were that no emission unit sampling or ambient air emissions surveillance is recommended. However, the authors recommended ambient air baseline particulate background (e.g., gross alpha/beta and gamma scan) measurements and baseline external dose measurements because this regional information is currently lacking.

5.0 References

- 40 CFR 61, as amended. *National Emission Standards for Hazardous Air Pollutants* (NESHAP), Appendix B, "Test Methods."
- 40 CFR 61, as amended. *National Emission Standards for Hazardous Air Pollutants* (NESHAP), Appendix D, "Methods for Estimating Radionuclide Emissions."
- 40 CFR 61, as amended. *National Emission Standards for Hazardous Air Pollutants* (NESHAP), Appendix E, "Compliance Procedures Methods for Determining Compliance with Subpart I."
- 40 CFR 61, as amended. *National Emission Standards for Hazardous Air Pollutants* (NESHAP), Subpart H, "National Emission Standards for Emissions of Radionuclides Other than Radon from Department of Energy Facilities."
- 40 CFR 61, as amended. *National Emission Standards for Hazardous Air Pollutants* (NESHAP), Subpart Q, "National Emission Standards for Radon Emissions from Department of Energy Facilities."
- 40 CFR 61, as amended. *National Emission Standards for Hazardous Air Pollutants* (NESHAP), Subpart T, "National Emission Standards for Radon Emissions from the Disposal of Uranium Mill Tailings."
- Barnett JM. 2018. Pacific Northwest National Laboratory Potential Impact Categories for Radiological Air Emission Monitoring. PNNL-19904, Rev. 5, Pacific Northwest National Laboratory, Richland, WA
- Barnett JM, KM Meier, SF Snyder, EJ Antonio, BG Fritz, and TM Poston. 2012. *Data Quality Objectives Supporting Radiological Air Emissions Monitoring for the Marine Sciences Laboratory, Sequim Site*. PNNL-22111, Pacific Northwest National Laboratory, Richland, WA.
- DOC—U.S. Department of Commerce. 2011. 2010 Census Summary File 1-Washington, 2010 Census of Population and Housing [wa_2010_sf1_asr_city.xlsx], U.S. Census Bureau, Department of Commerce, Washington, D.C. Last accessed 3/18/2014 at http://www.ofm.wa.gov/pop/census2010/data.asp.
- DOE—U.S. Department of Energy. 1995. "Memorandum of Understanding Between the U.S. Environmental Protection Agency and the U.S. Department of Energy Concerning the Clean Air Act Emission Standards for Radionuclides 40 CFR Part 61 Including Subparts H, I, Q & T" (letter to E. Ramona, U.S. Environmental Protection Agency) from Raymond Berube, U.S. Department of Energy, Washington, D.C., May 16.
- DOE—U.S. Department of Energy. 2010. *Calculating Potential-to-Emit Radiological Releases and Doses*. DOE/RL-2006-29, Rev 1, Richland Operations Office, Richland, WA.
- DOE—U.S. Department of Energy. 2020. *Radiation Protection of the Public and the Environment*. DOE Order 458.1, Chg 4, Office of Environment, Health, Safety & Security, Washington, D.C.
- EPA—U.S. Environmental Protection Agency. 1989. *User's Guide for the COMPLY Code*. EPA 520/1-89-003, Revision 2, U.S. Environmental Protection Agency, Office of Radiation and Indoor Air, Washington, D.C. Applicable to COMPLY v1.7; Last accessed (3/22/18): https://www.epa.gov/radiation/users-guide-comply-code-revision-2.

NCRP—National Council on Radiation Protection and Measurements. 2009. *Ionizing Radiation Exposure of the Population of the United States*. NCRP, Bethesda, MD.

PNSO—Pacific Northwest Site Office. 2020. *PNNL 2020 Sequim Campus Master Plan*. PNNL-29685, U.S. Department of Energy, Pacific Northwest Site Office, Richland, WA.

Snyder SF. 2020. EMP, Attachment 3, *Dose Assessment Guidance*, PNNL-20919-3, Rev. 2, Pacific Northwest National Laboratory, Richland, WA.

Snyder SF and JM Barnett. 2020. PNNL Sequim Campus Radionuclide Air Emissions Report for Calendar Year 2019. PNNL-22342-8, Pacific Northwest National Laboratory, Richland, WA.

Snyder SF, JM Barnett, KM Meier, LE Bisping. 2019. *Data Quality Objectives Supporting Radiological Air Emissions Monitoring for the Marine Sciences Laboratory, Sequim Site*. PNNL-22111, Rev. 1, Pacific Northwest National Laboratory, Richland, WA.

Snyder SF and DJ Rokkan. 2016. *Calculating Potential-to-Emit Radiological Releases and Doses*. DOE/RL-2006-29, Revision 2, U.S. Department of Energy, Richland Operations Office, Richland, WA.

WAC—Washington Administrative Code. 2007. *Ambient Air Quality Standards and Emission Limits for Radionuclides*. WAC-173-480, Statutory Law Committee, Olympia, WA.

WAC—Washington Administrative Code. 2019. *Radiation Protection – Air Emissions*. WAC-246-247, Statutory Law Committee, Olympia, WA.

WDOH—Washington State Department of Health. 2018. *Radioactive Air Emissions License for Pacific Northwest National Laboratory Site – Sequim Washington Facility*. RAEL-014, Renewal 1 (Effective Date: 01-01-2018), Radioactive Air Emissions Section, Richland, WA.

Zuljevic N, TE Seiple, SF Snyder. 2016. *Battelle Land–Sequim Regional Population*. PNNL-25305, Pacific Northwest National Laboratory, Richland, WA.

Appendix A

List of Radioactive Materials Handled or Potentially Handled, or Authorized for Use at the PNNL Sequim Campus in 2020

Appendix A: List of Radioactive Materials Handled or Potentially Handled, or Authorized for Use at the PNNL Sequim Campus in 2020

Table A.1. List of Radioactive Materials Handled or Potentially Handled, or Authorized for Use at the PNNL Sequim Campus in 2020

Ac-225	Au-195	C-11	Co-58m	F-18	Ho-166	K-42	Nb-91	Pa-234m
Ac-226	Au-195m	C-14	Co-60	Fe-55	Ho-166m	Kr-81	Nb-91m	Pb-203
Ac-227	Au-196	C-15	Co-60m	Fe-59	I-122	Kr-81m	Nb-92	Pb-204m
Ac-228	Au-196m	Ca-41	Cr-49	Fr-221	I-123	Kr-83m	Nb-92m	Pb-205
Ag-105	Au-198	Ca-45	Cr-51	Fr-222	I-124	Kr-85	Nb-93m	Pb-209
Ag-106m	Au-198m	Ca-47	Cr-55	Fr-223	I-125	Kr-85m	Nb-94	Pb-210
Ag-108	Au-199	Cd-107	Cs-131	Ga-67	I-126	Kr-87	Nb-94m	Pb-211
Ag-108m	Ba-131	Cd-109	Cs-132	Ga-68	I-128	Kr-88	Nb-95	Pb-212
Ag-109m	Ba-131m	Cd-111m	Cs-134	Ga-70	I-129	Kr-89	Nb-95m	Pb-214
Ag-110	Ba-133	Cd-113	Cs-134m	Ga-72	I-130	Kr-90	Nb-96	Pd-103
Ag-110m	Ba-133m	Cd-113m	Cs-135	Gd-148	I-130m	La-137	Nb-97	Pd-107
Ag-111	Ba-135m	Cd-115	Cs-135m	Gd-149	I-131	La-138	Nb-97m	Pd-109
Ag-111m	Ba-137m	Cd-115m	Cs-136	Gd-150	I-132	La-140	Nb-98	Pd-109m
Ag-112	Ba-139	Cd-117	Cs-137	Gd-151	I-132m	La-141	Nd-144	Pd-111
Al-26	Ba-140	Cd-117m	Cs-138	Gd-152	I-133	La-142	Nd-147	Pd-112
Al-28	Ba-141	Ce-139	Cs-138m	Gd-153	I-133m	La-144	Ni-56	Pm-143
Am-240	Ba-142	Ce-141	Cs-139	Gd-159	I-134	Lu-177	Ni-57	Pm-144
Am-241	Ba-143	Ce-142	Cs-140	Ge-68	I-134m	Lu-177m	Ni-59	Pm-145
Am-242	Be-10	Ce-143	Cs-141	Ge-69	I-135	Mg-27	Ni-63	Pm-146
Am-242m	Be-7	Ce-144	Cu-64	Ge-71	In-106	Mg-28	Ni-65	Pm-147
Am-243	Bi-207	Cf-249	Cu-66	Ge-71m	In-111	Mn-52	Np-235	Pm-148
Am-244	Bi-208	Cf-250	Cu-67	Ge-75	In-111m	Mn-52m	Np-236	Pm-148m
Am-244m	Bi-210	Cf-251	Dy-159	Ge-77	In-112	Mn-53	Np-236m	Pm-149
Am-245	Bi-210m	Cf-252	Dy-165	Ge-77m	In-112m	Mn-54	Np-237	Pm-150
Am-246	Bi-211	Cl-36	Dy-169	H-3	In-113m	Mn-56	Np-238	Pm-151
Ar-37	Bi-212	Cm-241	Er-169	Hf-175	In-114	Mo-93	Np-239	Po-208
Ar-39	Bi-213	Cm-242	Er-171	Hf-177m	In-114m	Mo-93m	Np-240	Po-209
Ar-41	Bi-214	Cm-243	Es-254	Hf-178m	In-115	Mo-99	Np-240m	Po-210
Ar-42	Bk-247	Cm-244	Eu-150	Hf-179m	In-115m	Mo-103	O-15	Po-211
As-73	Bk-248m	Cm-245	Eu-150m	Hf-180m	In-116	Mo-104	O-19	Po-212
As-74	Bk-249	Cm-246	Eu-152	Hf-181	In-116m	Mo-105	Os-185	Po-212m
As-76	Bk-250	Cm-247	Eu-152m	Hf-182	In-117	N-13	Os-191	Po-213
As-77	Br-82	Cm-248	Eu-152n	Hg-203	In-117m	Na-22	P-32	Po-214
At-217	Br-82m	Cm-249	Eu-154	Hg-205	Ir-189	Na-24	P-33	Po-215
At-218	Br-83	Cm-250	Eu-154m	Hg-206	Ir-190	Na-24m	Pa-231	Po-216
Au-193	Br-84	Co-56	Eu-155	Ho-163	Ir-192	Nb-100	Pa-232	Po-218
Au-193m	Br-84m	Co-57	Eu-156	Ho-164	Ir-194	Nb-101	Pa-233	Pr-142

Table A.1 (cont'd)

Pr-143	Ra-226	Rh-104m	Sc-44m	Sn-125	Tc-98	Th-233	U-240	Y-91m
Pr-144	Ra-227	Rh-105	Sc-46	Sn-125m	Tc-99	Th-234	V-48	Y-92
Pr-144m	Ra-228	Rh-105m	Sc-47	Sn-126	Tc-99m	Ti-44	V-49	Y-93
Pt-191	Rb-81	Rh-106	Sc-48	Sr-82	Tc-101	Ti-45	W-181	Yb-164
Pt-193	Rb-81m	Rn-218	Se-75	Sr-83	Tc-103	Ti-51	W-185	Yb-165
Pt-193m	Rb-82	Rn-219	Se-77m	Sr-85	Tc-106	T1-200	W-185m	Yb-166
Pt-195m	Rb-82m	Rn-220	Se-79	Sr-85m	Te-121	T1-201	W-187	Yb-167
Pt-197	Rb-83	Rn-222	Se-79m	Sr-87m	Te-121m	T1-202	W-188	Yb-169
Pt-197m	Rb-84	Rn-224	Si-31	Sr-89	Te-123	T1-204	Xe-122	Yb-175
Pt-198m	Rb-84m	Ru-103	Si-32	Sr-90	Te-123m	Tl-206	Xe-123	Yb-177
Pt-199	Rb-86	Ru-105	Sm-145	Sr-91	Te-125m	Tl-206m	Xe-125	Zn-65
Pt-199m	Rb-86m	Ru-106	Sm-146	Sr-92	Te-127	T1-207	Xe-127	Zn-69
Pu-234	Rb-87	Ru-97	Sm-147	Ta-179	Te-127m	T1-208	Xe-127m	Zn-69m
Pu-235	Rb-88	S-35	Sm-148	Ta-180	Te-129	T1-209	Xe-129m	Zr-88
Pu-236	Rb-89	Sb-122	Sm-151	Ta-182	Te-129m	Tl-210	Xe-131m	Zr-89
Pu-237	Rb-90	Sb-122m	Sm-153	Ta-182m	Te-131	Tm-168	Xe-133	Zr-89m
Pu-238	Rb-90m	Sb-124	Sm-155	Ta-183	Te-131m	Tm-170	Xe-133m	Zr-93
Pu-239	Re-186	Sb-124m	Sm-156	Tb-157	Te-132	Tm-171	Xe-135	Zr-95
Pu-240	Re-186m	Sb-124n	Sm-157	Tb-158	Te-133	U-232	Xe-135m	Zr-97
Pu-241	Re-187	Sb-125	Sn-113	Tb-160	Te-133m	U-233	Xe-137	Zr-98
Pu-242	Re-188	Sb-126	Sn-113m	Tb-161	Te-134	U-234	Xe-138	Zr-99
Pu-243	Rh-101	Sb-126m	Sn-117m	Tc-95	Th-227	U-235	Xe-139	Zr-100
Pu-244	Rh-101m	Sb-127	Sn-119m	Tc-95m	Th-228	U-235m	Y-88	-
Pu-246	Rh-102	Sb-128	Sn-121	Tc-96	Th-229	U-236	Y-89m	-
Ra-223	Rh-102m	Sb-128m	Sn-121m	Tc-96m	Th-230	U-237	Y-90	-
Ra-224	Rh-103m	Sb-129	Sn-123	Tc-97	Th-231	U-238	Y-90m	-
Ra-225	Rh-104	Sc-44	Sn-123m	Tc-97m	Th-232	U-239	Y-91	-

Appendix B COMPLY Unit Dose Factors

Appendix B: PNNL Sequim Campus 2020 COMPLY Unit Dose Factors and 2020 Meteorological Data

COMPLY v1.7.1 (EPA 1989), Level 4, was used to determine unit-release dose factors, which represent impacts to a hypothetical receptor. Two sets of unit-release dose factors were calculated, one set with no wind rose (NWR) and another set with the 2020 wind rose (i.e., meteorological data) entered. COMPLY input for each set is provided in Table B.1 with results indicated in Table B.2.

For the NWR set, the 230 m receptor from the *Central Campus* point of assumed releases was used with other assumptions listed in Table B.1. When no wind rose is supplied, the model uses the default assumption that the wind blows toward the receptor 25% of the time.

The second set of COMPLY input parameters listed in Table B.1 uses 2020 meteorology (Table B.3) and the direction-specific potential receptor distances (Table 3.1) to determine more precise unit-release dose factors. Using these inputs, COMPLY indicated the 230 m WNW receptor was the maximally exposed individual (MEI). This was the same as the all-directions closest-receptor-distance that was user-entered in the first set of dose factors.

For unit dose factor determinations (Table B.2), the appropriate solubility class (DOE 2010) was applied, replacing the DOE 2010 solubility classifications (F, M, S) with the analogous solubility classifications available in COMPLY (D, W, Y, respectively). The COMPLY default inhalation solubility class, in the following table, are used as simplifying, overestimating assumptions for dose determination (see solubility class preferences in Table 3.1 of Snyder and Rokkan 2016).

The 2020 PNNL Sequim Campus meteorological data details are provided in Table B.3. Tabulated data indicate that winds are most common from the W and WNW directions, which are seaward from the Campus. Fractional direction frequencies can be compared to the NWR, Level 4, assumption applied in the NWR unit dose factor calculations.

Table B.1. COMPLY Input Parameters

Parameter	J-MSL Value (Level 4, NWR) ^(a)	J-MSL Value (Level 4 with 2020 wind rose)
Nuclide names	<varies by="" year=""></varies>	<varies by="" year=""></varies>
Concentrations (Ci/m³)	NA	NA
Annual possession amount (Ci)	NA	NA
Release rates (Ci/yr or Ci/s)	<varies ci="" year=""></varies>	<varies ci="" year=""></varies>
Release height (m)	5 m	5 m
Building height (m)	5 m	5 m
Stack or vent diameter (m)	NA	NA
Volumetric flow rate (m ³ /s)	NA	NA
Distance from source-to-receptor (m)	230 m ^(a)	NA
Source and receptor on same building?	N	N
Input wind rose?	NA	Y
Building width (m)	5 m	5 m
Building length (m)	$NA(NWR)^{(b)}$	5 m
Stack distances from file?	NA	Y <enter and="" file="" save="" to=""></enter>
Wind speed (m/s) - 2020	1.6 m/s	NA
Distances to sources of food production (m)	230 m ^(b)	NA
Stack temperature (°F)	NA	NA
Ambient air temperature (°F)	NA	NA
Wind rose	NA(NWR)(c)	<enter and="" file="" save="" to=""></enter>

NA = not applicable.

- (a) The No Wind Rose (NWR) option was not used for CY2020 compliance determinations.
- (b) Smallest potential MEI distance.
- (c) NA(NWR) = not applicable because NWR data is used.

Table B.2. PNNL Sequim Campus MEI Unit Dose Factors

Nuclide	Footnote	COMPLY Solubility Class	CY2020 Unit Dose Factor (230 m receptor and NWR) (mrem/yr EDE per Ci/yr released)	CY2020 Unit Dose Factor (a) (2020 wind rose and 2020 receptor distances) (mrem/yr EDE per Ci/yr released)
Am-241	1 oothote	W		<u> </u>
AIII-241		VV	13,100	2070.0
Cs-137		D	525	82.4
Cm-244		W	7300	1150.0
I-125		D	94.9	14.8
I-129		D	1410	220.0
Np-237		W	17,300	2720.0
Pb-210	(b)	D	1230	187.0
Ra-228		W	663	102.0
Th-232	(c)	W	49,200	7770.0

Bold font = alpha-emitting nuclides. All others are beta/gamma emitters.

EDE = effective dose equivalent.

- (a) Using meteorological data, the receptor identified for all dose factor COMPLY cases was 230 m WNW of the Central Campus release location, which happens to be the same as the closest potential MEI location.
- (b) The solubility class listed is the only available option in COMPLY v1.7.1.
- (c) Solubility class S is preferred, but the default class W was used as an overestimating assumption.

 Table B.3. PNNL Sequim Campus 2020 Meteorological Data

Wind			
Direction	Wind Blows	Fraction of	Average Wind Speed
From	Toward	2020	≥ 1 mph (mph)
N	S	0.053	3.71
NNE	SSW	0.025	2.79
NE	SW	0.021	2.51
ENE	WSW	0.020	2.32
Е	W	0.027	2.58
ESE	WNW	0.032	2.88
SE	NW	0.076	5.08
SSE	NNW	0.035	2.88
S	N	0.035	2.06
SSW	NNE	0.050	1.89
SW	NE	0.077	2.01
WSW	ENE	0.084	2.34
W	E	0.166	3.59
WNW	ESE	0.157	5.02
NW	SE	0.096	4.00
NNW	SSE	0.046	3.62

City of SequimCity Manager152 W Cedar StSequim, WA 98382-3317

C Bush

Clallam County
 Department of Community Development
 223 East 4th Street, Suite 5
 Port Angeles, WA 98362-3000

ME Winborn, Director

Clallam County Commissioners
 223 East 4th Street, Suite 4
 Port Angeles, WA 98362-3000

R Johnson, Commissioner M Ozias, Commissioner B Peach, Commissioner

 Confederated Tribes of the Umatilla Indian Reservation
 Energy and Environmental Sciences
 Department of Natural Resources
 46411 Ti'mine Way

Pendleton, OR 94801

M Murphy, Program Manager (PDF)

1 Hoh Tribe P.O. Box 2179; 2464 Lower Hoh Road Forks, WA 98331-2196

D Gomez, Tribal Chairwoman

1 Jamestown S'Kallam Tribe 1033 Old Blyn Highway Sequim, WA 98382-7670

WR Allen, Chairman

Lower Elwha Klallam Tribe
 2851 Lower Elwha Road
 Port Angeles, WA 98363-8409

FG Charles, Chairwoman

Makah Indian TribeP.O. Box 115Neah Bay, WA 98357-0115

TJ Greene, Sr., Chairman

 Olympic Region Clean Air Agency (ORCAA)
 2940 B Limited Lane NW, Suite B Olympia, WA 98502-6503

F McNair, Executive Director

1 Port Gamble S'Kallam Tribe 31912 Little Boston Road NE Kingston, WA 98346-9700

JC Sullivan, Chairman

1 Quileute Nation P.O. Box 279 La Push, WA 98350-0279

D Woodruff, Chairman

 U.S. Department of Energy-Headquarters 1000 Independence Ave Washington, D.C. 20585-0001

JM Blaikie	$(PDF)^1$
AC Lawrence	(PDF)
D Favret	(PDF)
A Wallo III	(PDF)
A Williamson	(PDF)

U.S. Department of Energy
 National Nuclear Security Administration
 Sandi Field Office
 P.O. Box 5400
 Albuquerque, NM 87185-5400

D Bytwerk (PDF)

¹ (PDF) = electronic distribution only

2	U.S. Environmental Protection Agency Region 10 Stationary Source Unit Office of Air and Waste		1	Mid-Columbia Libraries 405 S Dayton Street Kennewick, WA 99336-5660	
	1200 Sixth Avenue Suite 900, A' Seattle, WA 98101	WT-150		Kyle Cox, Director	(PDF)
2	J McAuley K McFadden	(PDF) (PDF)	1	North Olympic Library System Sequim Branch 630 N Sequim Avenue Sequim, WA 98382-3148	
3	U.S. Environmental Protection Agency			Sequiii, WA 98382-3148	
	W.J. Clinton Building, West 1301 Constitution Avenue, NW		<u>O</u> 1	<u>NSITE</u>	
	Washington, D.C. 20004 Cube 1417D		29 Pacific Northwest National Laborat		oratory
	RT Peake	(PDF)		CM Andersen	(PDF)
	DJ Schultheisz	(PDF)		BG Anderson	(PDF)
	JP Walsh	(PDF)		EJ Antonio	(PDF)
	or wast	(121)		MA Aranda	(PDF)
1	Washington State Department of	Ecology		JM Barnett (3)	J2-25
	Hanford Project Office			JM Becker	(PDF)
	3100 Port of Benton Blvd			LE Bisping	(PDF)
	Richland, WA 99354-1670			I Bociu	(PDF)
	C Wend	B5-18		SD Cooke	(PDF)
	C Welld	DJ-10		TR Daves	(PDF)
6	Washington State Department of	Loglth		TE Davis	(PDF)
6	Washington State Department of WDOH - Radioactive Air Emissi			CA Dissing	SEQUI
	309 Bradley Blvd., Suite 201	ions section		JP Duncan	K7-70
	Richland, WA 99352-4524			DL Edwards	(PDF)
	Kicilialiu, WA 99332-4324			RT Jeters	(PDF)
	SD Berven	(PDF)		KM McDonald	J2-25
	CA Kennedy	(PDF)		AK McDowell	(PDF)
	PJ Martell, Manager (2)	B1-42		AL Miracle	(PDF)
	TA Rogers	(PDF)		HL Newsome	(PDF)
	CN Sanders	(PDF)		CJ Nichols	(PDF)
	RJ Utley	(PDF)		CP O'Donnell	(PDF)
				SB Reed	(PDF)
				JM Rishel	J2-25
LI	<u>BRARIES</u>			SK Sanan	(PDF)
				SF Snyder (2)	K7-68
1	Richland Public Library			MJ Stephenson	J2-25
	955 Northgate Drive			JE Strivens	(PDF)
	Richland, WA 99352-3505			PNNL Reference Library	(PDF)
				Rad Air File Plan A1.1.1.4	J2-25

4 U.S. Department of Energy Pacific Northwest Site Office

CL Arm	(PDF)
JL Carlson	(PDF)
TM McDermott (2)	K9-42
TP Pietrok	(PDF)